Lake Okeechobee

Climate Change Sensitivity Analysis

Karl E. Havens

Professor, UF/IFAS Fisheries and Aquatic Sciences
Director, Florida Sea Grant College Program
E-mail: khavens@ufl.edu

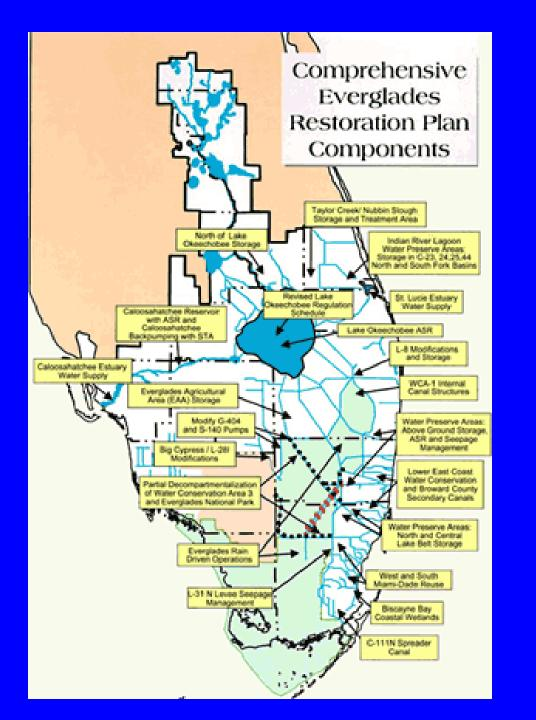


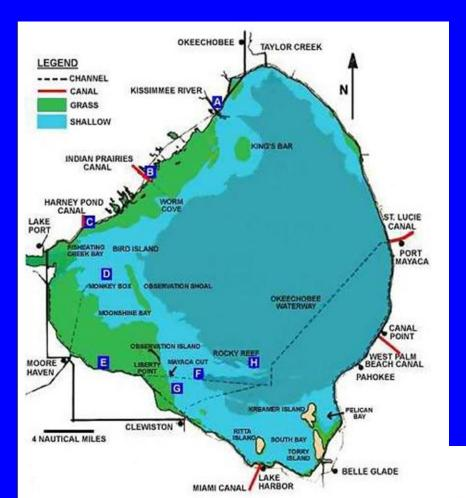



Objectives

 Present output from the SFWMM regarding Lake Okeechobee hydrology under different future climate conditions

- Present hypotheses about ecological and water quality responses
- Identify unacceptable future conditions
- Discuss major reasons for uncertainty





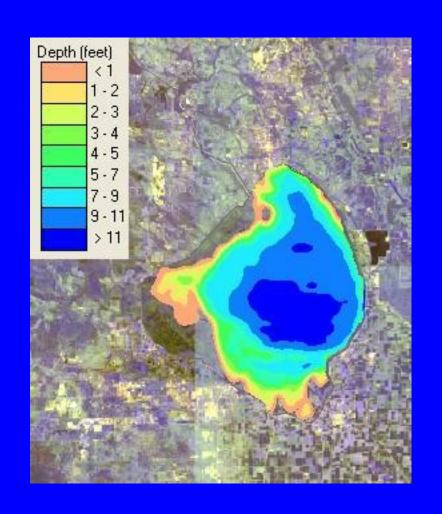


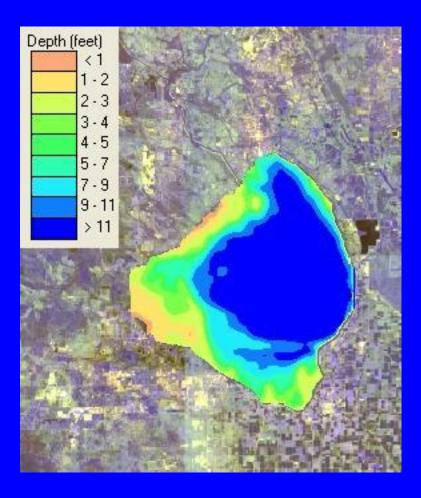




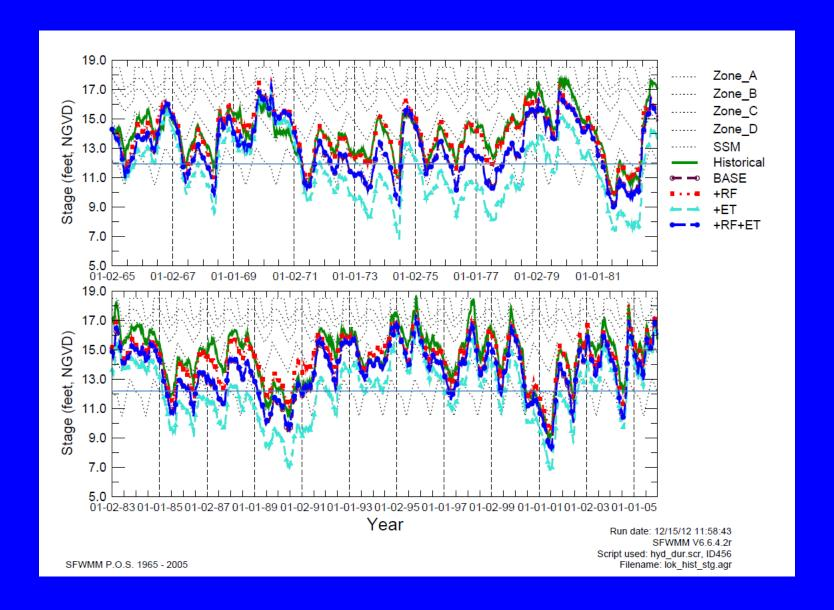
Stage 12 ft NGVD

Stage 15 ft NGVD

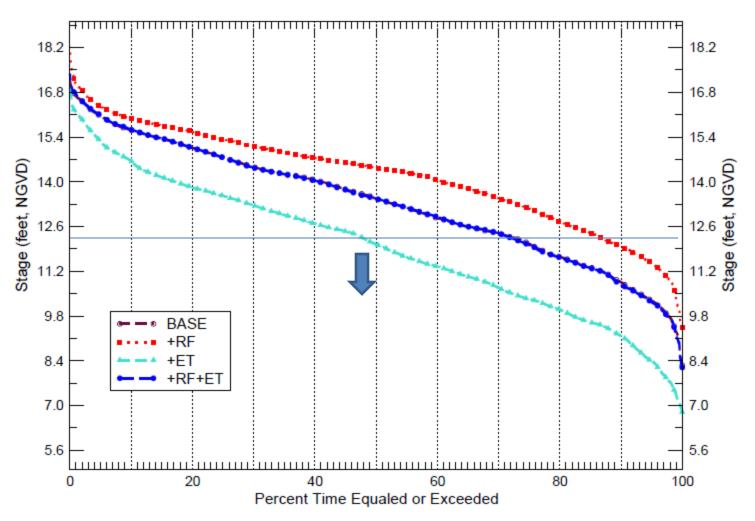




Scenarios: increased RF, increased ET, increased RF and ET



Stage Duration Curves for Lake Okeechobee



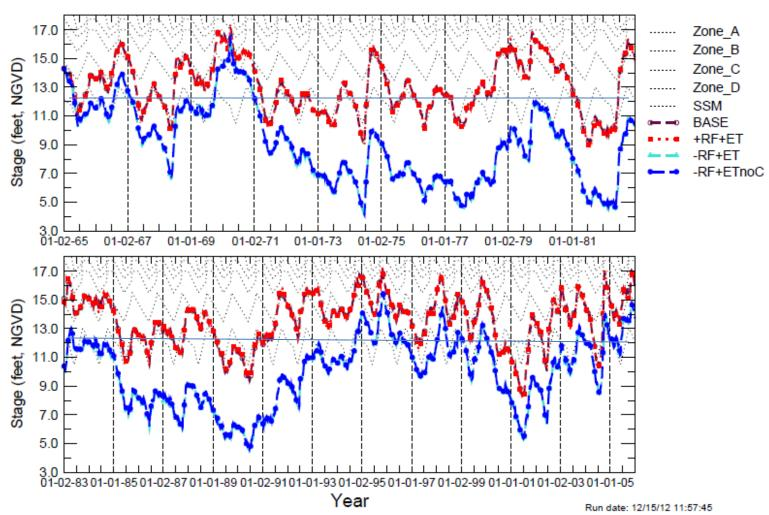
Run date: 12/15/12 11:58:44 SFWMM V6.6.4.2r Script used: hyd_dur.scr, ID456 Filename: lok_dai_stgdur.agr

Anticipated Ecological Responses:

- +RF + ET scenario does not substantively affect the hydrograph compared to the CERP base condition
- +RF scenario: does not markedly affect occurrence of damaging high lake levels; reduces occurrence of low lake levels that are beneficial to periodically drying out near-shore areas for soil oxidation and maintaining submerged vegetation diversity
- +ET scenario: drastically lowers lake stage, with low water levels reaching 7 ft, and range as much as 9 ft between years. Marked changes in the ecosystem might occur, including potential cycling between woody vegetation in littoral zone and death of those plants on flooding; perhaps a lack of a substantive SAV community and associated impacts to fish; and increased pelagic TP and turbidity when water levels are low.

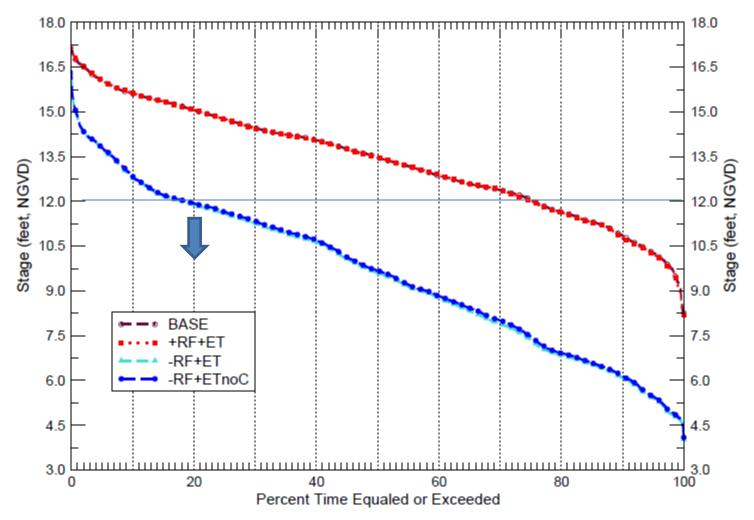
Scenarios: increased RF+ET, decreased RF+ET

Stage Hydrographs for Lake Okeechobee



SFWMM V6.6.4.2r Script used: hyd_dur.scr, ID456 Filename: lok_dai_stg.agr

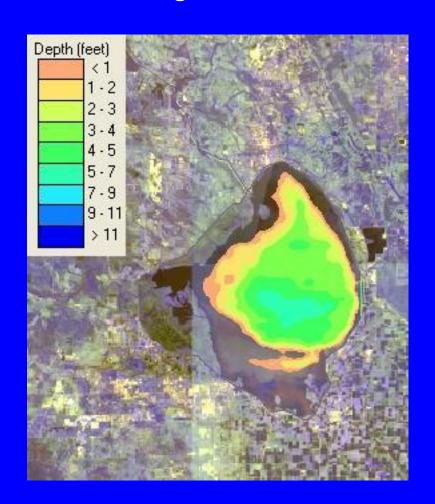
Stage Duration Curves for Lake Okeechobee

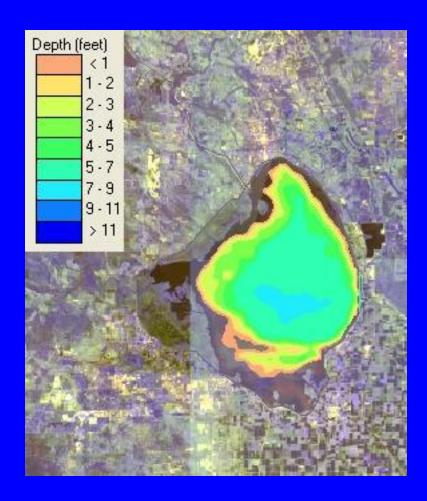


Run date: 12/15/12 11:57:46 SFWMM V6.6.4.2r Script used: hyd_dur.scr, ID456 Filename: lok_dai_stgdur.agr

Stage 5 ft NGVD

Stage 7 ft NGVD





Anticipated Ecological Responses:

- +RF + ET scenario does not substantively affect the hydrograph compared to the CERP base condition
- -RT+ET scenario drastically lowers water level, to <5 ft and to near 7 ft for prolonged periods of time. Yet, there also are times when water level rises above 16 ft (an 11 ft range). Under these conditions the lake is expected to become very different. The littoral zone at low water level likely dominated by upland plants, which then will be killed during flooding. SAV community may not be viable under these conditions because the shallow water zone often will overly fluid mud. High TP and turbidity expected when stage is low, and perhaps intensive algal blooms around the pelagic fringe.

Reasons for Uncertainty:

- Scenarios of +ET and/or –RF: water levels become so low that they go outside the range of any prior observations – in regard to both their level and their duration of occurrence.
- It is possible to estimate what this will mean for the littoral zone and pelagic zone based on long period of drying in the upper littoral zone in some recent droughts and knowledge about wind effects on sediment re-suspension.
- However, it is most challenging to project what this wide range of fluctuation in water levels would do to the lake's SAV assemblage and the critical habitat it provides for fish.
- A 3D visualization of the lake with extent of mud sediments would help us to discern potential changes.

Thank you





